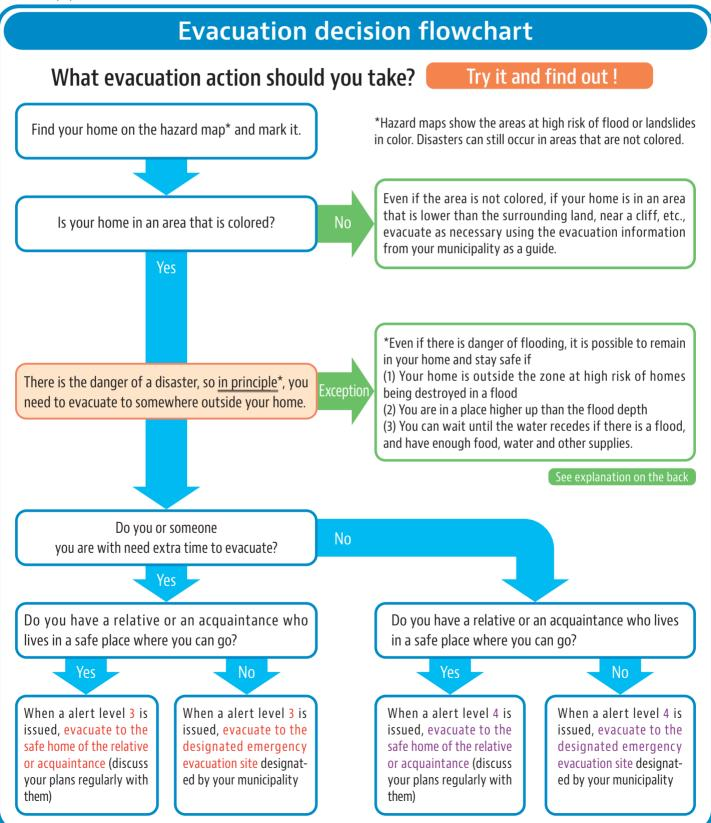
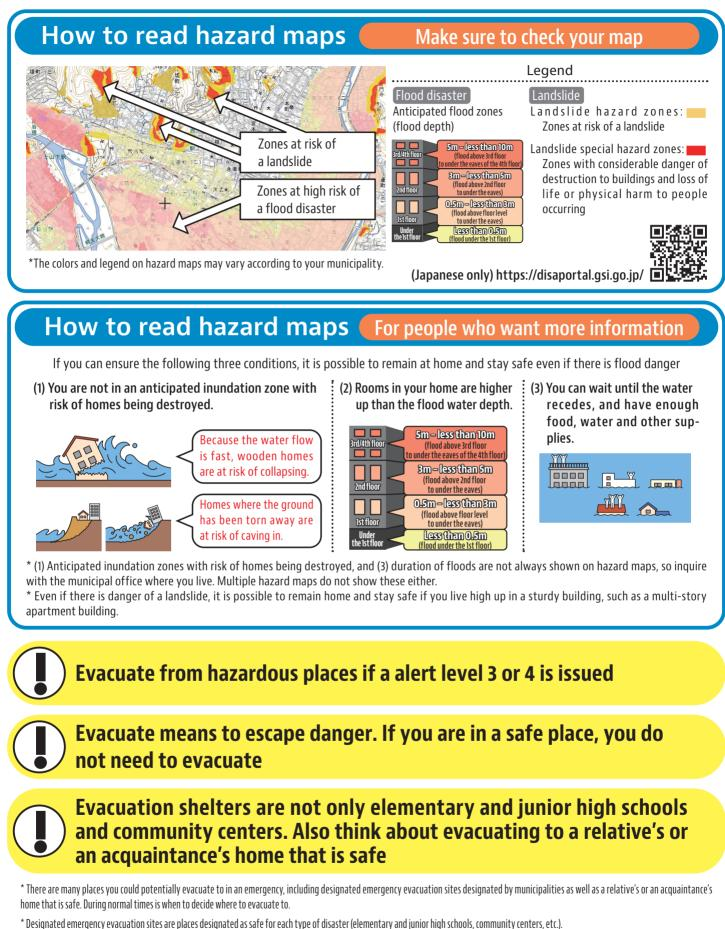
### Be prepared for typhoons and heavy rains by checking the evacuation decision flowchart together with a hazard map



With the mindset of protecting your own life, check the disaster risks at your home and the actions you should take.



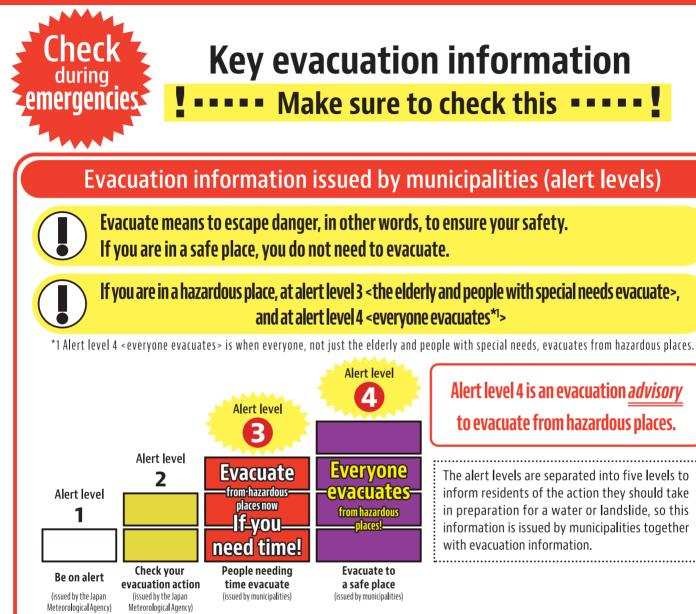
### Reference information for the evacuation decision flowchart **u**



\* If your home is damaged and you cannot go back after the disaster situation has calmed down, go to a designated evacuation shelter to stay there for a while.

If you are unsure about anything, inquire at the municipal office where you live. Reference: Cabinet Office's Disaster Management in Japan webpage: Working Group on the Review of Evacuation from Typhoon No. 19 in October 2019 (in Japanese) (http://www.bousai.go.jp/fusuigai/typhoonworking/index.html)

## Check the key evacuation information and evacuate during a typhoon and/or heavy rain



#### Alert level 5 means that a disaster is already occurring.

• If a alert level 5 is issued and you have not yet evacuated, take the best action you can to protect your life, such as moving to a safer location in your home, or moving to a safer building if there is one nearby.

•Alert level 5 disaster occurrence information provides <u>information within the scope available</u> when municipalities have been able to get a picture of the disaster. <u>This information is not always issued</u>.



Evacuating outdoors is dangerous during heavy rains. Please also avoid car travel during heavy rains.



# Alert level 4 is an evacuation advisory or evacuation warning (emergency)\*<sup>2</sup>. In either case, you should always evacuate at alert level 4.

• <u>Alert level 4 evacuation advisories</u> are issued taking into account factors such as the time needed to evacuate and the time of sunset, so it is necessary to evacuate from hazardous places when the advisory is issued.

\*2 <u>Alert level 4 evacuation warnings (emergency) are not always</u> issued, and are sometimes issued urgently according to local conditions or to repeatedly urge people to evacuate.

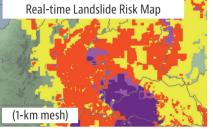
River level and rain information (information corresponding to alert levels) issued by the Ministry of Land, Infrastructure, Transport and Tourism, the Japan Meteorological Agency, and prefectural governments

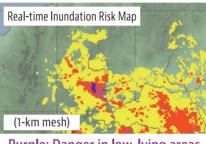
#### Check conditions in the area where you live using Real-time Risk Map

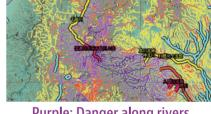
• If the Japan Meteorological Agency issues information corresponding to the alert levels\* for individual municipalities, check the detailed information (Real-time Risk Map) that tells you about conditions in the area where you live. Purple indicates high danger.

• There are Real-time Risk Map alert services that will automatically send alerts to your smartphone when there is danger in the area where you live if you register your address, so please use one of the services.









Search

Real-time Flood Risk Map

Real-time Risk Map

Purple: Danger near cliffs and mountain streams

Purple: Danger in low-lying areas Pu

Purple: Danger along rivers

\* Information announced by individual municipalities includes heavy rain emergency warnings, landslide alerts, and flood warnings.

#### Make sure to evacuate at the alert levels issued by your municipality Voluntarily evacuate early using information about the river level and rain from the Japan Meteorological Agency, etc. as a guide

Name: Alert level Issued by: Municipalities, etc. Content: Evacuation information			Name: Information corresponding to the alert levels Issued by: Japan Meteorological Agency, prefectures, etc. Content: River level and rain information		
Alert level	Required action	Evacuation information		Disaster and weather information <b>(I</b> nf Flood information (Rivers)	ormation corresponding to alert levels) Landslide information (Rain)
5	Best action to protect your life	Disaster occurrence	Equivalent to <b>5</b>	Flood event information	Heavy rain emergency alert (landslide)
4	Everyone evacuates from hazardous places	Evacuation advisory (Evacuation warning "emergency")	Equivalent to 4	Flood danger	Landslide alert
3	The elderly and others evacuate from hazardous places!	Prepare to evacuate/ The elderly and others begin evacuating	Equivalent to 3	Flood alert Flood warning	Heavy rain warning
2	Check how to evacuate using a hazard map,etc.	Heavy rain advisory Flood advisory	lquivulant to 2	Flood advisory	
1	Stayelart	Early advisory	liquivalant to ]		

\*Same information in evacuation guidelines in an easier-to-understand language

Municipal leaders make comprehensive decisions about alert level (evacuation information) announcements based on information corresponding to the alert levels (river and rain information) as well as local land use, past disaster information and other data. Therefore, the timing and regions for which alert levels and information corresponding to the alert levels are issued may not always match.

If you are unsure about anything, inquire at the municipal office where you live. Reference: Cabinet Office's Disaster Management in Japan webpage: Working Group on the Review of Evacuation from Typhoon No. 19 in October 2019 (in Japanese) (http://www.bousai.go.jp/fusuigai/typhoonworking/index.html)